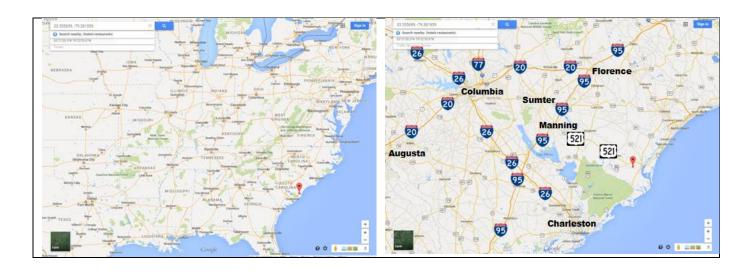
3 V 888 Woodstock St Georgetown, SC 29440 33.355699, -79.381939

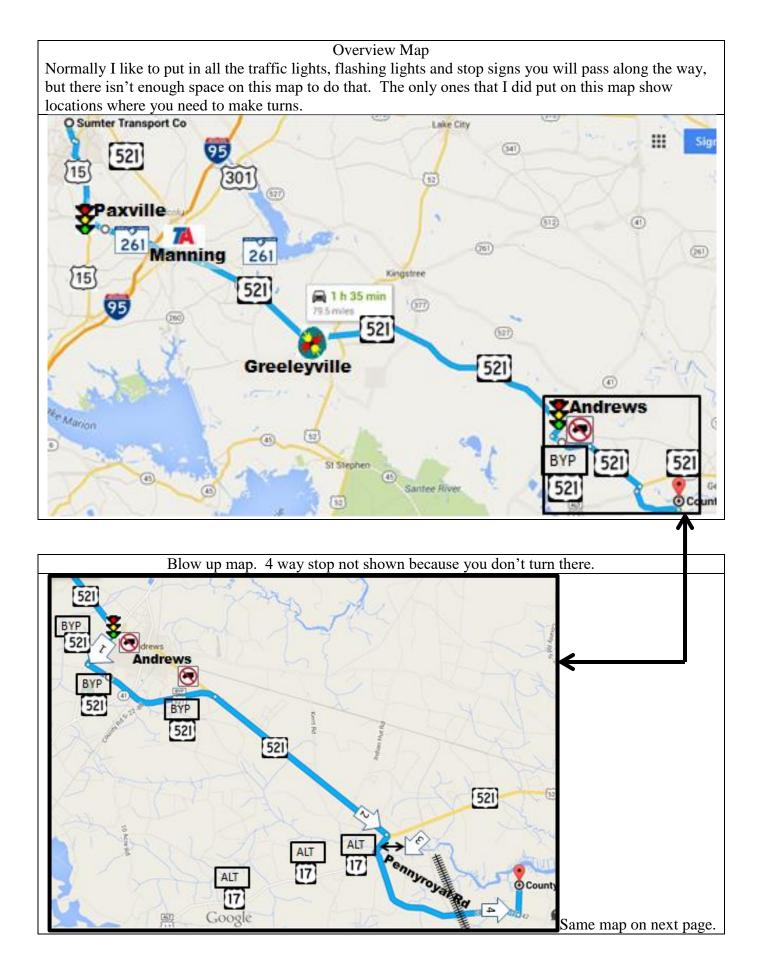


(Fre	om	STC) Intersection of Cl	lipper Rd and	1 US-15	
R				Paxville SC	
	S	US-15	8.3	LGT	
L	E	SC-261	_]		
ST	E S	SC-261 US-521		23.8	
ST	S	US-521			Greeleyville SC FY
L				Andrews SC	
L	S	US-521	27.4	LGT	
R	S	US-521 BYP	1.2		
L	S	US-521 BYP	_ }	10	Near
ST	ST	US-521	J	10	Georgetown SC On Curve
R				After Small	
	S	US-17 ALT	0.6	Bridge	
L			1	.9 miles after RR	
		Pennyroyal Rd	5	Stone Sign LHS	
L		3V Driveway	1	Gate	

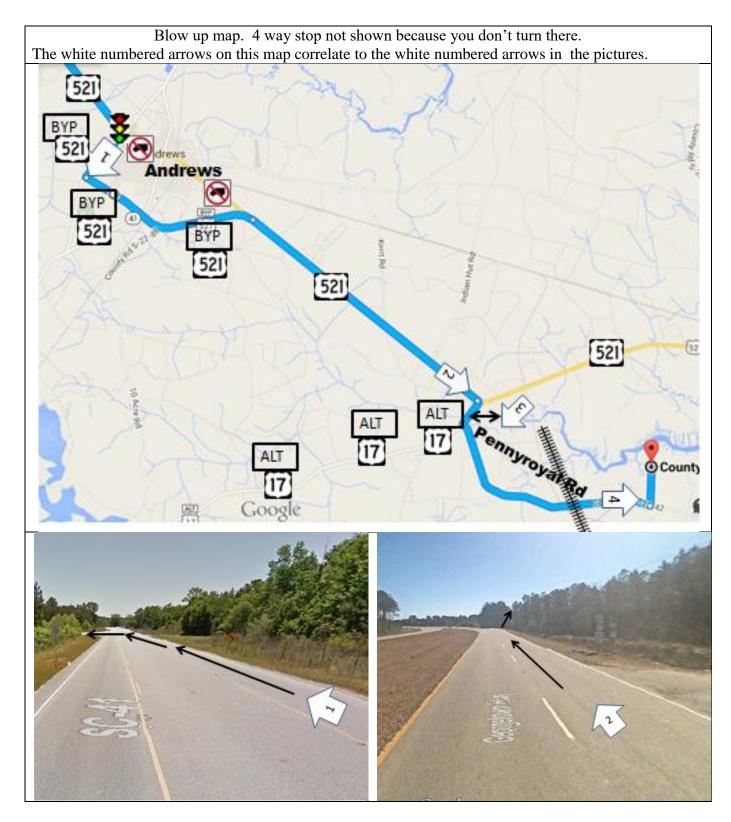
This may seem like a long set of directions, but once you've driven it once or twice you will have it down pat.

To simplify this just get on South US-521 and follow it until you get to ALT US-17. Then pick up the directions from there. Just remember to take the US-521 bypass around Andrews SC because they don't want trucks going thru their town.

Normally you pick up here at 3V and deliver to Geocycle in Holly Hill. To see which is quicker I ran 2 routs thru Google Maps. Google Maps shows it takes the same amount of time to run the back roads as it does to go back to Manning and take I-95 South. When I do this run I go back to Manning and take I-95 South.



888 Woodstock St Georgetown, SC 29440 33.355699, -79.381939



3 V

Page **3**



